1971: GENOCIDE-TORTURE ARCHIVE & MUSEUM

By

S M Nuruddin Reyad 15308016

A thesis submitted to the Department of Architecture in partial fulfillment of the requirements for the degree of Bachelor of Architecture

> Department of Architecture Brac University May, 2020

© 2020. Brac University All rights reserved. It is hereby declared that

- The thesis submitted is my/our own original work while completing degree at Brac University.
- 2. The thesis does not contain material previously published or written by a third party, except where this is appropriately cited through full and accurate referencing.
- 3. The thesis does not contain material which has been accepted, or submitted, for any other degree or diploma at a university or other institution.
- 4. I/We have acknowledged all main sources of help.

Student's Full Name & Signature:

S M Nuruddin Reyed 15308016

Approval

The project titled "1971: GENOCIDE-TORTURE ARCHIVE & MUSEUM" submitted by S M Nuruddin Reyad (ID-15308016).

Of Fall, 2020 has been accepted as satisfactory in partial fulfillment of the requirement for the Bachelor of Architecture degree on 31 December, 2020.

Examining Committee:

Supervisor: (Member)

Fuad Hassan Mallick, PhD Professor and Dean, School of Architecture and Design

Supervisor: (Member)

Professor Iftekhar Ahmed (Ph.D.) Associate Professor, Department of Architecture, BRACU

Supervisor: (Member)

Abul Fazal Mahmudun Nobi Senior Lecturer, Department of Architecture

Departmental Chairperson: (Chair)

Zainab Faruqui Ali, PhD Professor, Department of Architecture

Abstract

In 1971, Bangladesh fought the Bangladesh Liberation War against Pakistan to become an Independent country, which resulted in the secession of East Pakistan from the Islamic Republic of Pakistan and established the sovereign nation called Bangladesh. Surely, 1971 is our biggest achievement but the scratches it left behind in the heart of the people of Bangladesh cannot be demolished in any way. The most highlight of our liberation war is genocide and torment. The Genocides and Torment carried out by Pakistan Armed force and their collaborators during the liberation war of Bangladesh (East Pakistan) in 1971 can barely be compared with any other slaughter within the world history. The main objective of this project is to honour the martyrs of the liberation war of Bangladesh. Numerous of the young people don't know about their sacrifices and struggles before, during and after that liberation war. As a national organization, the objectives of the archive and museum are to develop a rich genocide archive, conduct research activities, spot the killing fields and mass graves across the country, create database of killing fields, publish related book, publication, network with global genocide museum, organize exhibitions of evidences of genocide, institution and organize related events. Moreover, this project will help to realize the next generation that behind our victory there was a lot of blood, shed, tears, anger, torture, insult, and pain.

iv

Acknowledgement

In writing the acknowledgement for this paper, I would start off by thanking the Almighty for having let me complete my thesis.

At first who I would have to thank would be my parents, who have inspired, supported and helped me through my whole course of studying architecture in each and every mean.

I would take this opportunity to thank Dr Zainab F. Ali, Dr Fuad Hassan Mallick, Khondokar Hasibul Kabir, Iftekhar Ahmed, Mahmud un Nabi, Imon Chowdhooree and Zillur Rahman for helping and guiding me to complete my thesis project at BRAC university. I would like to specifically I thank Dr Zainab F. Ali madam for guiding and inspiring me during my bad days.

Apart from the list of teachers, there would be some seniors from whom I have learnt a great deal. I am thankful to kazi najeeb hasan bhaia, Md. Mazharul Haque Tonmoy bhaia and Nuha Annoor Pabony apu for their guidance and help over the past few years. Special thanks to Turjoy Chowdhury bhaia who have helped a lot by giving me all the necessary data and information that I needed for my thesis work.

Jubayer H Siddiqui, Fabliha Afsara Noor, Ashfak Chowdhury Omi, Sadia Ishtiaque, অনন্যা সরকার, Ananna Hossain, Oeshmita Dhrubaa, Elham Rahman, Zawad Bin Miraj, Tamanna Tabassum thank you for all the help I have gotten from you all through my academic years at BRAC university. Last but not the least special thanks to Sadia istique and Ashfak Chowdhury Omi for helping me thoroughly through my thesis work.

Table of Contents

Declarationii
Approval iii
Abstractiv
Acknowledgementv
Table of Contentsvi
Chapter 1:Introduction1
1.1 Introduction to the Project1
1.2 Aim and Objectives of the Project
1.3 Project Summary
Chapter 2: Literature Review5
2.1 The term - Genocide5
2.2 Chronology of Bangladeshi liberation war
Chapter 3: Site Appraisal
3.1 Site surroundings10
3.2 Historical Development of the Site12
3.3 Geographical Characteristics of the Site13
3.4 Land-use Pattern of the Surroundings13
3.5 vegetation
3.6 Accessibility and Connectivity14

3	3.7 Climatic Conditions
3	3.8 Socio-Cultural and Economic Contexts17
3	3.9 Images of Existing Site Condition
Chapter	r 4: Case Study Appraisal20
4	4.1 Jewish Museum, Berlin / Studio20
Chapter	r 5: Program Appraisal27
5	5.1 Far calculation
5	5.2 Developed program
Chapter	r 6: Design Considerations
6	5.1 Preserving existing nature
6	5.2 Creating public realm
6	5.3 Ensuring universal design
Chapter	r 7: Design Suggestions32
7	7.1 Stories
7	7.2 Concept
7	7.3 Pattern Generation & development
7	7.4 Sketches
7	7.5 Program Diagram
7	7.6 Plan
7	7.7 Spot Section
7	7.8 Circulation Diagram41

Refere	ences	.49
	7.11 Digital Visualization	.43
	7.10 Elevation	.42
	7.9 Sections	.42

1.1 Introduction to the Project

Genocide is a term used to describe violence against members of a national, ethnic, racial or religious group with the intent to destroy the entire group. According to the contemporary international law, genocide is a crime that can take place both in time of war as well as in time of peace. Contemporarily, majority people globally are oblivious regarding the dreadful massacre that has occurred in the past few decades worldwide. The inadequacy of the sources and the number of museums representing the horrific history of these genocides are nearly non-existent, thereby resulting in the unawareness amongst people. In light to this situation, it is fundamental to generate such a platform, which would not only develop an understanding but would also strengthen the consciousness amidst a nation, over a thoroughfare of the genocide. So, genocide museum is a platform which helps to understand that the genocide was not an accident in history; it was not inevitable. It occurred because individuals, organizations, and governments made choices that not only legalized discrimination but also allowed prejudice, hatred, and ultimately resulted in mass murder.

In 1971, Bangladesh fought the Bangladesh Liberation War against Pakistan to become an Independent country, which resulted in the secession of East Pakistan from the Islamic Republic of Pakistan and established the sovereign nation called Bangladesh. Surely, 1971 is our biggest achievement but the scratches it left behind in the heart of the people of Bangladesh cannot be demolished in any way. The most highlight of our liberation war is genocide and torment. The Genocides and Torment carried out by Pakistan Armed force and their collaborators during the liberation war of Bangladesh (East Pakistan) in 1971 can barely be compared with any other slaughter within the world history. After World War II, such a number

of people have never been murdered together no place within the world but in Bangladesh inside just nine months within the year 1971. During the nine-month term of the war, the Pakistani Armed force, with the help of nearby collaborators efficiently executed mass killing, raping, slaughtering, looting and so on. Indeed, after the official finishing of the war on 16 December there were reports of killings being committed by either the equipped Pakistani officers or by their collaborators. In just nine months the Pakistani armed force and their collaborators have slaughtered 3 million Bengalis. This enormous slaughter of Pakistan made a gigantic buzz around the world in favour of Bengali country. Still Bangladesh has not however been able to pick up worldwide acknowledgment of genocide committed in 1971. We always glorify the victory part of our liberation war, but we forget that Genocide and Torture is equally important as victory. Our lack of concern on Genocide-Torture let the distortion of history develop like lush bush. The youth, who are assumed to require the opportunity to construct a non-communal Bangladesh, are befuddled presently. In our country, some people dare to question the genocide and torture of our liberation war. The reason is not to give proper attention and priority to Genocide and Torture.

So, keeping that in mind D. Muntassir Mamoon, the President of 'Bangladesh Itihas Sommiloni', Bangladesh based social organization aims to study, practice, and spread secular and pro-people history proposed country's first ever Genocide and Torture Museum in Khulna. After his proposal, **1971: Genocide and torture Archive and Museum** was founded in Khulna in May 2014. It's the first Genocide Museum of Bangladesh. Honorable Prime Minister Sheikh Hasina has given them a land and house to support this noble cause. It was founded in Khulna, because during our liberation war, a number of genocides were committed at Khulna and among all the genocides, the biggest one was committed at Chuknagar, Khulna. But that house was not sufficient enough to support all the facilities. So, the Ministry of Cultural Affairs has proposed a new museum and archive building in that given land. This project will help teaching about human possibilities in extreme and desperate situations, by considering the actions of perpetrators and victims as well as other people who, due to various motivations, may tolerate, ignore or act against hatred and violence. This can develop an awareness not only of how hate and violence take hold but also of the power of resistance, resilience and solidarity in local, national, and global contexts.

1.2 Aim and Objectives of the Project

- The main objective of this project is to honour the martyrs of the liberation war of Bangladesh.
- To develop a rich genocide archive, conduct research activities, spot the killing fields and mass graves across the country, create database of killing fields, publish related book, publication, network with global genocide museum, organize exhibitions of evidences of genocide, institution and organize related events.
- To make the present and next generation realize 'FREEDOM' is not just a SEVEN-letter word. It is consisted of blood, shed, tears, anger, torture, insult and pain.

1.3 Project Summary

Name of the Project: 1971: Genocide-Torture Archive & Museum

Implementer of the Project: Ministry of Cultural Affairs of Bangladesh

Location: Munshipara, Khulna.

Site area available for the Project Development: 74468 sft.

Proposed built-up area of the Project: 107770 Sft.

Proposed Program of the Project:

Education:

Library Archive Research Center Storage Toilet

Administrative:

Admin Office Publication Offices Conference Room Storage Toilet

Gallery:

Permanent Gallery Temporary Gallery Open Gallery Storage Toilet

Other:

Multipurpose hall Seminar Hall Dormitory Book Shop Restaurant Parking etc.

2.1 The term - Genocide

The Term "Genocide" The term "genocide" did not exist before 1944. It is a very specific term, referring to violent crimes committed against groups with the intent to destroy the existence of the group. Human rights, as laid out in the US Bill of Rights or the 1948 United Nations Universal Declaration of Human Rights, concern the rights of individuals. In 1944, Polish Jewish lawyer Raphael Lemkin (1900-1959) coined the term "genocide" in a book documenting Nazi policies of systematically destroying national and ethnic groups, including the mass murder of European Jews. He formed the word by combining genos-, from the Greek word for race or tribe, with - cide, from the Latin word for killing.

On December 9, 1948, in the shadow of the Holocaust and in no small part due to the tireless efforts of Lemkin himself, the United Nations approved the Convention on the Prevention and Punishment of the Crime of Genocide. This convention establishes "genocide" as an international crime, which signatory nations "undertake to prevent and punish." It defines genocide as:

Genocide means any of the following acts committed with intent to destroy, in whole or in part, a national, ethnical, racial or religious group, as such:

a. Killing members of the group;

b. Causing serious bodily or mental harm to members of the group;

c. Deliberately inflicting on the group conditions of life calculated to bring about its physical destruction in whole or in part;

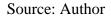
d. Imposing measures intended to prevent births within the group;

5

e. Forcibly transferring children of the group to another group.



Genocide – historical timeline:



2.2 Chronology of Bangladeshi liberation war

1947 - British colonial rule over India ends. A largely Muslim state comprising East and West Pakistan is established, either side of India. The two provinces are separated from each other by more than 1,500 km of Indian Territory.

1948 - Governor-General of Pakistan Muhammad Ali Jinnah arrived in Dhaka on 19 March, 1948. On 21 March, at a civic reception at Racecourse Ground, he claimed that the language issue was designed by a "fifth column" to divide Pakistani Muslims. Jinnah further declared that "Urdu, and only Urdu" embodied the spirit of Muslim nations and would remain as the state language. He called those "Enemies of Pakistan" who disagreed with his views. This sparks off immediate student protest.

1949 - The Awami League is established to campaign for East Pakistan's autonomy from West Pakistan.

1952 - Abdul Matin forms "Dhaka University's State Language Committee" in language protest. Shorbodolio Kendrio Rashtrobhasha Kormi Porishod decide to declare February 21 as the day for strikes throughout the province terming the day as "Bhasha Dibosh" (Language Day). Gaziul Haq and Abdul Matin led student procession.

- Section 144, banning all processions and meetings for 30 days, imposed by District Magistrate of Dhaka.

- Peaceful student, and later public, protest leads to killing by armed police. Amongst the dead is a 9 year old boy. They become the first shaheeds (martyrs) of Bangladesh. Chief Minister Nurul Amin ignores plea by Maulana Tarkabagish and others. Curfew announced by government. Gayebana Janaza held for Ekushey shaheeds, but more people killed by police again. First Shaheed Minar created in Dhaka.

1956 - Bengali was declared as one of the state languages of Pakistan.

1966 - Six points Bengali nationalist movement led by Sheikh Mujibur Rahman emerges.

1968 - Agartala conspiracy case filed by the government of Pakistan accusing Sheikh Mujibur Rahman and others of sedition.

7

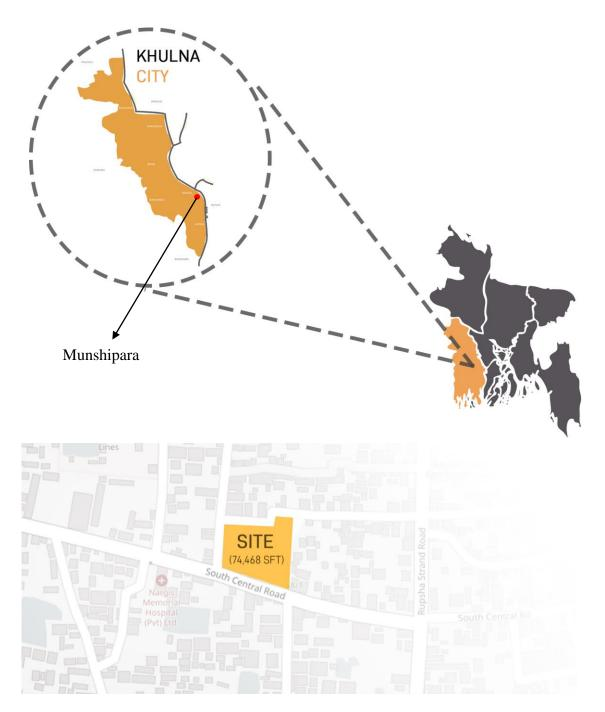
1969 - Mass uprising of 1969 in East Pakistan.

1970 - The Awami League wins an overwhelming election victory in East Pakistan. The government in West Pakistan refuses to recognise the results, leading to rioting.

Cyclone hits East Pakistan - up to 500,000 people are killed.

1971 - The genocide in Bangladesh began on 26 March 1971 with the launch of Operation Searchlight, as West Pakistan (now Pakistan) began a military crackdown on the Eastern wing (now Bangladesh) of the nation to suppress Bengali calls for self-determination. During the nine-month-long Bangladesh War for Liberation, members of the Pakistani military and supporting Islamist militias from Jamaat-e-Islami killed between 300,000 and 3,000,000 people and raped between 200,000 and 400,000 Bangladeshi women, according to Bangladeshi and Indian sources, in a systematic campaign of rape. The actions against women were supported by Jamaat-e-Islami religious leaders, who declared that Bengali women were gonimoter maal (Bengali for "public property"). As a result of the conflict, a further eight to ten million people, mostly Hindus, fled the country to seek refuge in neighbouring India. It is estimated that up to 30 million civilians were internally displaced out of 70 million. During the war, there was also ethnic violence between Bengalis and Urdu-speaking Biharis. Biharis faced reprisals from Bengali mobs and militias and from 1,000 to 150,000 were killed. Other sources claim it was up to 500,000.

There is an academic consensus that the events which took place during the Bangladesh Liberation War constituted a genocide, and warrant judicial accountability. **Location:** Site for the proposed 1971: GENOCIDE-TORTURE ARCHIVE & MUSEUM is in the main city of Khulna. Khulna is one of the major cities in Bangladesh, the city is the divisional headquarter of Khulna Division.

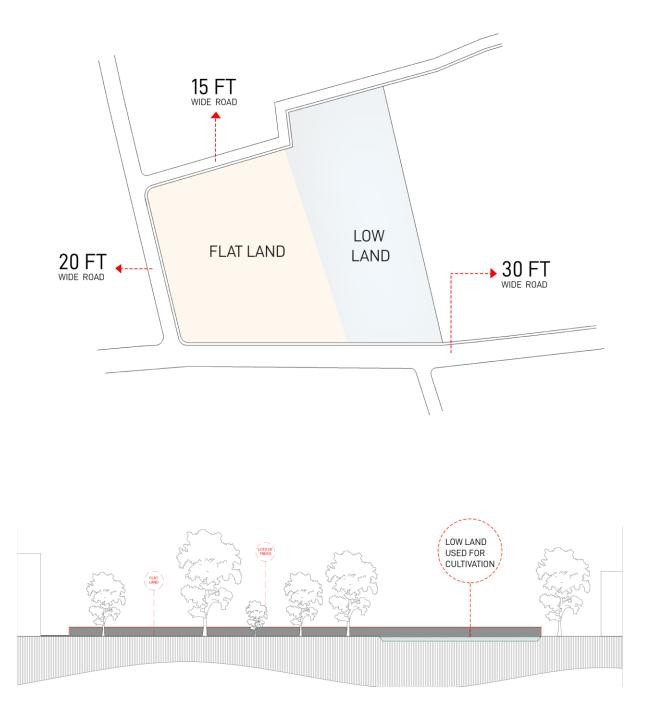


3.1 Site surroundings

There are many important aspects surrounding the site. The site is situated at Munshipara, Khulna which is a very densely populated residential area.




There is Khulna Zilla School (approx. 500m) on the north of the site, 7 no Rupsha river ghat (approx. 700m) on the east side, as well as Khulna Ferry Terminal & Khulna Zilla Stadium (approx. 1.2 km) on the west and several important administrative buildings and school-colleges on the south. The site is located adjacent to the South Central Road of Khulna. The South-Central Road, Khulna is one of the known & most ancient roads of Khulna City.



3.2 Historical Development of the Site

"The very first Razakar camp and concentration center was set up in Khulna. The Chuknagar massacre which took place on May 20, 1971 is said to be one of the worst mass killings during the war. In addition, one of the largest killing fields in the country, Gollamari, is situated also in Khulna," said by documentary photo journalist Turjoy Chowdhury. There are many other places in Khulna like Forest ghat, Goalpara, Khalishpur, Charerhat and so on where mass killing and torture took places during the liberation war.

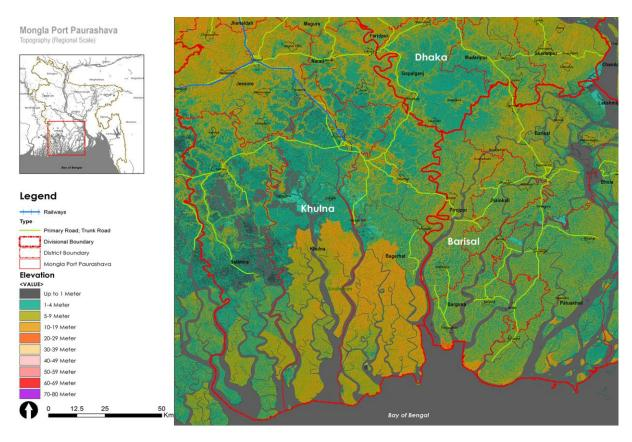


Genocide Location Map Source: Turjoy chowdhury

Though Khulna city has an enriched historical background, the site itself is not carrying any historical value. There used to be a two storied residential building on that site, but in May 2014, Honorable Prime Minister Sheikh Hasina has given the land and house to 1971: Genocide and torture Archive and Museum committee to make a new museum and torture archive there.

3.3 Geographical Characteristics of the Site

The Khulna District is a district of Bangladesh. It is located in the Khulna division. It has an area of 4394.45 km² and is bordered on the north by the Jessore District and the Narail District, on the south by the Bay of Bengal, on the east by the Bagerhat District, and on the west by the Satkhira District. There are plenty of trees in the proposed site area. Most of site is flat land and has few marsh surfaces. The land height is in the same level with the adjacent road.



Topography of Khulna Region (Source: Bengal Institute)

3.4 Land-use Pattern of the Surroundings

The site is situated in the heart of the Khulna city. Mainly this is located in a residential area. But there are several commercial, institutional, religious and civic buildings or lands around the site.

3.5 Vegetation

Khulna city, as a whole constitutes of an abundance of trees and vegetation. However, due to the dense urban development within the recent years, the percentage of trees have been decreasing rapidly. Hence, there is practically few amount of greenery left in the surrounding areas, but an ample amount of trees does exist enclosing the site.

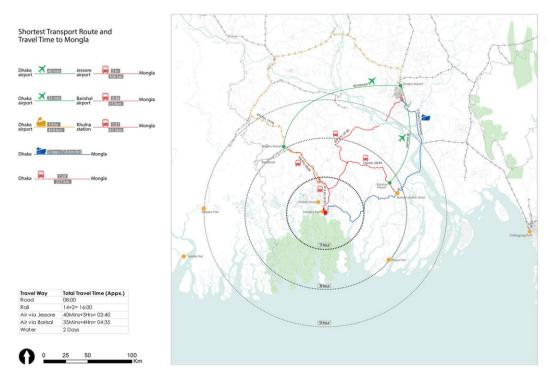


Vegetation mapping (Source: author)

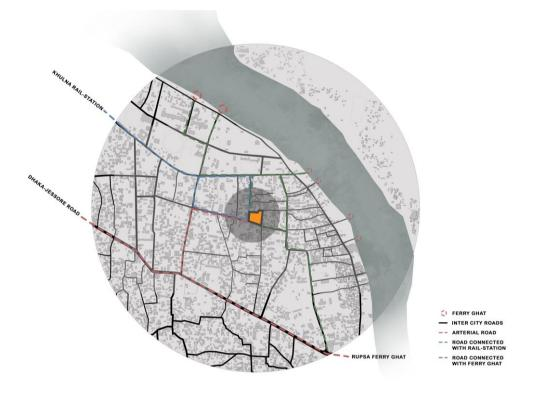
3.6 Accessibility and Connectivity

It will the very first Genocide Museum not just in Bangladesh but in South Asia. So, accessibility from the capital city is a very important consideration for the project. The site is mainly located in the heart of the Khulna city. In terms of the location of the site, it's a very potential place to build a museum. However, the site is easily accessible for the city people and

also convenient for the people from outside of Khulna because the Bus-terminal, Railwaystation or ferry ghat is easily accessible from the site.



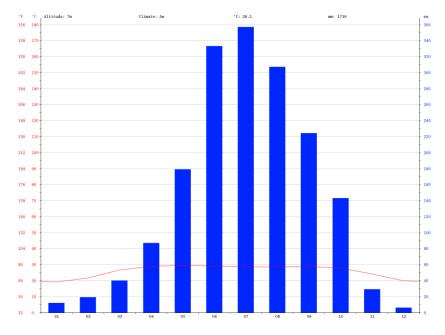
Accessibility or connectivity to Khulna from Dhaka (Source: Bengal Institute)



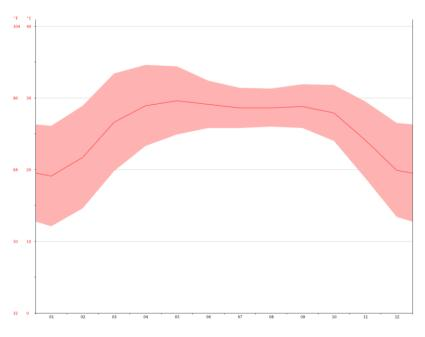
Accessibility or connectivity to the site (Source: author)

3.7 Climatic Conditions

The Khulna lies on 7m above sea level Khulna's climate is classified as tropical. The summers here have a good deal of rainfall, while the winters have very little. According to Köppen and Geiger, this climate is classified as Aw (winter dry season). he average annual temperature in Khulna is 26.1 °C | 78.9 °F. The annual rainfall is 1736 mm | 68.3 inch.



Khulna climate graph // weather by month (Source: climate-data.org)



Khulna average temperature (Source: climate-data.org)

3.8 Socio-Cultural and Economic Contexts

Khulna is Bangladesh's third-largest economic centre. North of the Port of Mongla, it has a variety of light and heavy industry. Major sectors are jute, chemicals, fish and seafood packaging, food processing, sugar milling, power generation and shipbuilding. In Khulna city there are also some important educational institute like KUET, Khulna University, Khulna medical college, Khulna agricultural university and so on. The literacy rate of the Khulna city is 59.1 percent, higher than the national average of 56.5 percent.



Educational and landmark mapping (Source: author)

Munshipara is also a very important place of Khulna city. Mainly middle class income family group of people use to live there. There are several educational institute, commercial and administrative services situated around that area.

3.9 Images of Existing Site Condition



Image 1: view towards the side access road from site (Source: author)



Image 2: view towards the side access road from site (Source: author)



Image 3: view towards the main access road from site (Source: author)



Image 4: current situation of the northern-east side of the site (Source: author)

4.1 Jewish Museum, Berlin / Studio

The initial Jewish Exhibition hall in Berlin was set up in 1933, but it wasn't open exceptionally long some time recently it was closed amid Nazi run the show in 1938. Tragically, the historical center remained empty until 1975 when a Jewish social bunch promised to revive the historical center endeavoring to bring a Jewish nearness back to Berlin. It wouldn't be until 2001 when Libeskind's expansion to the Jewish Historical center at long last opened (completed in 1999) that the historical center would at last build up a Jewish nearness inserted socially and socially in Berlin.

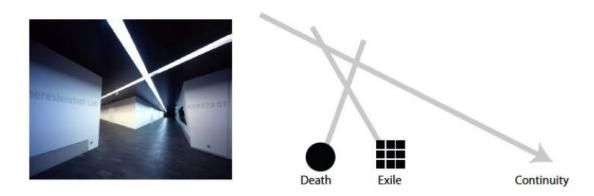
4.1.1 Form

The form of the museum is based on a broken straight and a continuous tortuous line. Libeskind called his project "Between the Lines" since the void and the notion of absence of Jew in Germany represented by empty spaces which are created not by the lines but by those spaces between the lines. The walls are important for they are the borders of those voids and this is the void "Between the Lines" The interesting thing is that no one who enters the building will experience it as a zigzag or a jagged bolt of lightning. There are only it's drowned resemblances as seen from above and will have virtually nothing to do with the volumes of space located inside" The Jewish Museum has a fearless form which represents a naked reality of its location history. The sharp angles, violent lines and a wounded body of zigzag form mirrors to the violent dark history of Jews.

4.1.2 Entrance

The access of the new building is very deep, around 10 meters under the foundation of Baroque building. There are tree accesses inside namely CONTINUITY, EXILE, and DEATH. Only one of the three paths leads to the museum gallery which is the longest one, the continuity. The continuity is a metaphor of the continuity of Jewish presence in Germany. The exile corridor leads to a garden which is somehow thrown of balance and the death road leads to the Holocaust tower which has no entrance.


4.1.3 Experiences

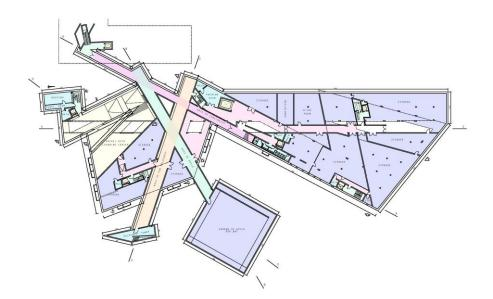


Exploring visitor's experience in interiors. Unhomely home which has been haunted by absence, silence and violence of Jewish memories presents feeling like terror inside its cold, spiritless and strange body. The Silence visitors experience terror differently in each space within one body of architecture.



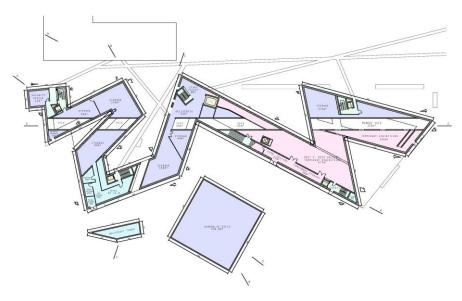
4.1.4 Plan analysis





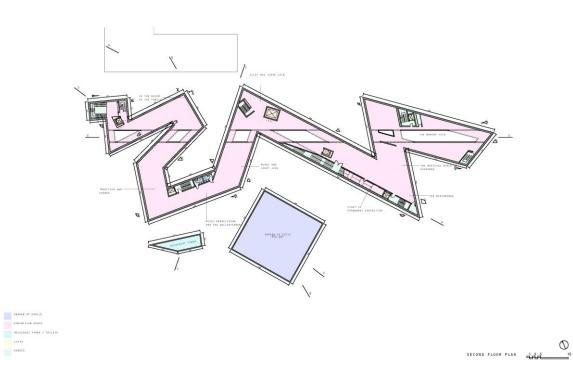
CARDEN OF EXHILE / STORAGE
ETHIBITION SPACE / CIRCULE
HOLOCHUST TOHER / TOJLETE
LEFTS J BAFAEL BOTH LEADENS CENTRE
CONCC3

BASEMENT PLAN

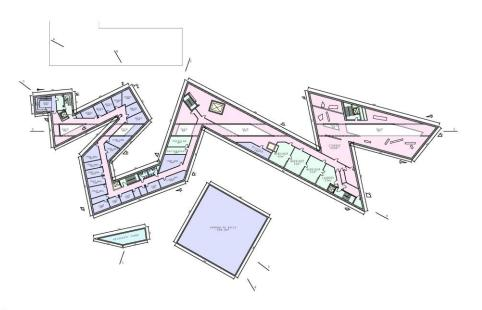


EARTER OF EXHLE / THEAR ENHLETER: EART BELLETER: EART EARTER EARTER EARTER EARTER

GROUND FLOOR PLAN

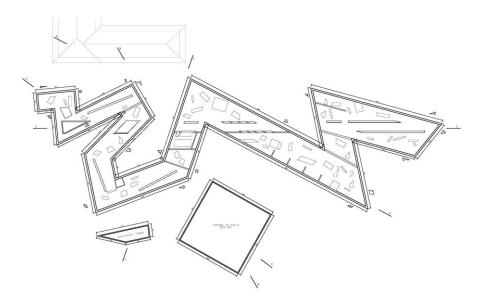


23



CARDEN OF EXALLS / STORAGE EXAMPLESTON SPACE HOLOCHUST TOMER / TOLLETS LIFTE CORCES / PROTOC. / RORCENC

THIRD FLOOR PLAN



ROOF PLAN 135 10

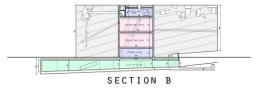
4.1.5 Section analysis

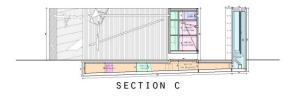
SECTION A





d، الم






SANGTE OF LINILE / INDUSE EMISTING MACE / CINCOLATION HOLOGOUT NORE / INICIT LINING CONC ENERGY ENERGY

4.1.6 Museum and Human Body

The scale of the architecture ridicules human proportion and embodies neither the perfect nor the grotesque human form. When confronted by the with draw exterior and disturbing interiors of the museum we find ourselves in another world in which we find ourselves not exactly at home, certainly in bodily and mental crisis. It is interesting, if we view the two building as human bodies. The new building is a fetus intertwined with its old parent. The baroque building is a pregnant of a violent history, and give birth to a new child with scared wounded skin to narrate and reveal this eventful history.



5.1 FAR Calculation

Land Area= 1.71 acre = 74468 sft

User type = E5 (E5 = Assembly)

- Road width = 30 ft or 9 m
- Total Buildable Area = 74468 X 6.5

= 484,042 sft

Total Proposed Buildable Area = 107770 sft

M.G.C. (Maximum Ground Coverage)

• 50% of land area

MGC = 74468 X 50%

= 37,234 sft

Setback

If the building is within 10 storied and the site area is more than 20 katha,

- Front setback: 1.50m
- Back/rear setback: 2m
- Side setback: 1.5m

Car parking

- Standard for museum: 200 sqm or 2152 sft (gross area) = 1 car parking
- So, total car parking required = 107770/2152 s ft = 50 car parking

5.2 Developed Program

Program for

	Functional space	Number of units	Number of users	Area per unit (in sft)	Total area (in sft)
А.	Administrative facilities				
1	Lobby	1			500
2	Director's Office and Toilet	1	1		300
3	Secretary	1	1		150
4	Curator's Office and Toilet	1			300
	Secretary	1	1		150
5	Collections Manager Office and Toilet	1	1		300
6	Secretary	1	1		150
7	Accounts and Finance In Charge	1	1		300
8	Accounts Manager's Office	1	1		150
9	Assistant Accounts Managers' Office	1	3		450
10	Conference Room	1	20		500
11	Head of Security	1	1		150
12	Deputy Head of Security	1	1		150
13	Head of Monitoring	1	1		150
14	Security Guards	1	3		300
15	Guide In-Charge	1	1		200
16	Doctor's Chamber	1	2		450
17	Program Manager	1	1		200
18	Assistant Program Manager	1	2		300
19	Hall Manager	1	1		200
20	Support Staff	1	2		200
21	Engineer	1	1		200
22	Assistant Engineer	1	2		300
23	Electrician	1	2		300
24	Mechanic	1	2		300
25	Lounge and Cafe	1			500
26	Toilet				400
				Subtotal 30%	7550 2265
				Circulation	2203

TOTAL

9815

В.	Training facilities			
1	SEMINAR HALL	1		2000
2	Toilet			400
3	Multipurpose room	1		4000
4	Workshop and Maintenance	2		2000
			Subtotal	8400

2004	
30%	2520
Circulation	2520
TOTAL	10920

C.	Museum facilities			
1	Gallery	4		35000
2	Toilet			800
3	Storage	1		10000
4	Storage-In-Charge Office and Toilet	1	1	300
5	Storage Manager	1	1	200
6	Assistant Storage Manager	1	2	300
7	Research Lab	1		500
8	Documentation Room	1		300
9	Research Officer	1	1	200
10	Assistant Research Officers	1	3	450
11	Toilet			400
12	LIBRARY Lobby	1		800
13	General Reading	1	100	3000
14	Stack Area	15000 books		1000
15	Audio Visual	1		500
16	Computer Lab	1	30	300
17	Toilet			400
18	Librarian's Office and Toilet	1	1	300
19	Assistant Librarians' Office	1	3	450
20	IT Officer	1	1	150
21	Assistant IT Officer	1	1	150
22	Archive	1		1000
23	Archiving-InCharge Office and Toilet	1	1	300
24	Assistant ArchiveIn-Charge Officer	1	2	300
25	Head of Publication's Office and Toilet	1	1	300
26	Publication Manager's Office	1	1	200
27	Assistant Publication Manager's Office	1	3	450
28	Lounge and Cafe	1		500
29	Toilet			400

Subtotal

30% Circulation	17685
TOTAL	76635

D.	Commercial facilities				
1	Canteen Dinning	2	40		4000
2	Kitchen	1			1500
3	Toilet				500
4					0
5					0
				Subtotal	6000
				30%	1800
				Circulation	
				TOTAL	7800

E.	Residential facilities				
1	Dorm with Toilet	6	10		2000
2					0
3					0
4					0
5					0
		•		Subtotal	2000
				30% Circulation	600

TOTAL built area 107770

2600

TOTAL

6.1 Preserving existing nature

Urban vegetation is one of the important infrastructural components of any urban ecosystem. The existence of well-distributed and abundant vegetation cover in cities can provide many benefits for city dwellers.

So, the approach while designing the project would be to keep as much trees as possible as well as conjugating the existing greeneries within the project.

6.2 Creating public realm


The public realm embraces the external places in our towns and cities that are accessible to all. These are the everyday spaces that we move through and linger within, the places where we live, work and play. The Public Realm belongs to everyone and High-quality public places are vital for creating harmonious, socially inclusive communities.

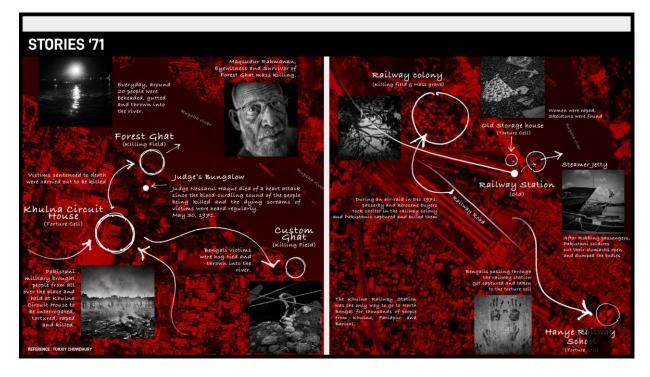
6.3 Ensuring universal design

Universal Design creates inclusive design solutions and promotes accessibility and usability, allowing people with all levels of ability to live independently. The ability of a person to remain as independent as possible can be influenced by how accessible and usable products, services and environments are. Factors that promote independent living, such as universal design, have a key role to play in dealing with this global phenomenon.

Chapter 7: Design Suggestions

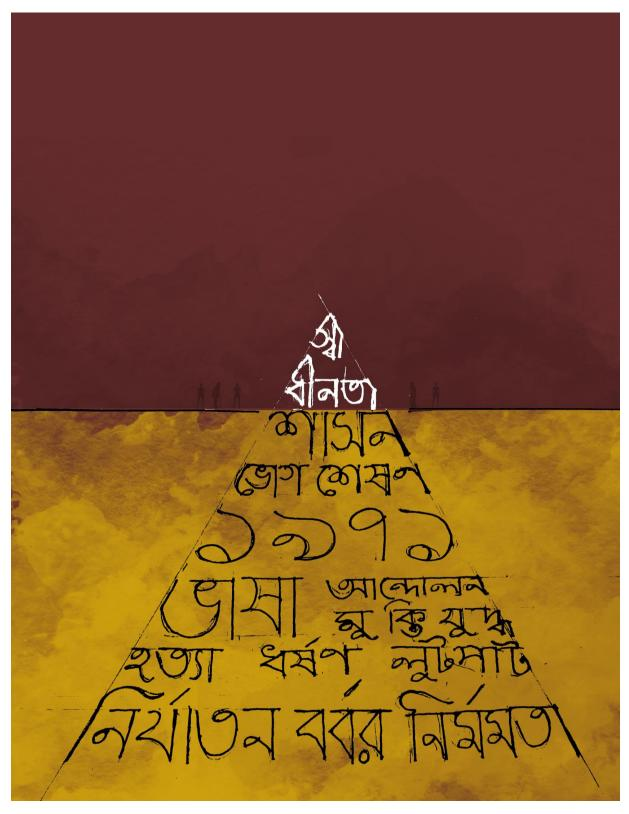
7.1 Stories





References: Turjoy Chowdhury

7.2 Concept




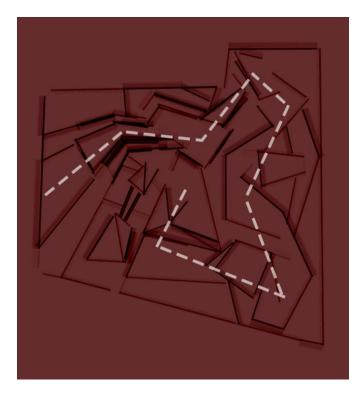
There are many unpleasant stories resting behind the victory of Bangladesh. Today's generation only celebrates the victory that we have got back then in 1971. However, behind all the celebration and happiness, resides a lot of pain, soreness, agony and suffering which is not

brought into light and about which very few people have knowledge on.

The concept for this project has come from the Iceberg Theory. As with an iceberg, only its tip is visible, while the bulk of it is below the water's surface, i.e., invisible.

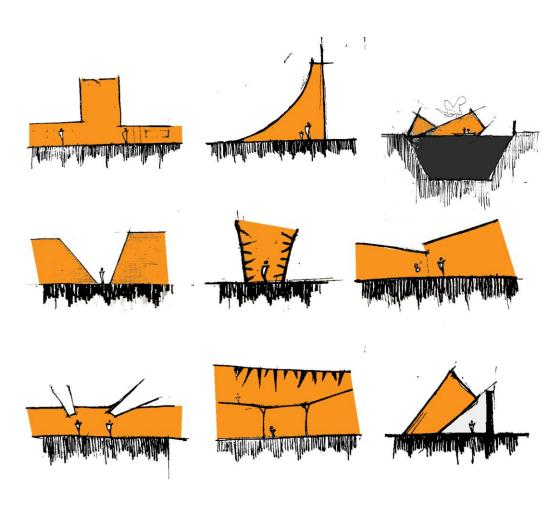
7.3 Pattern Generation & development

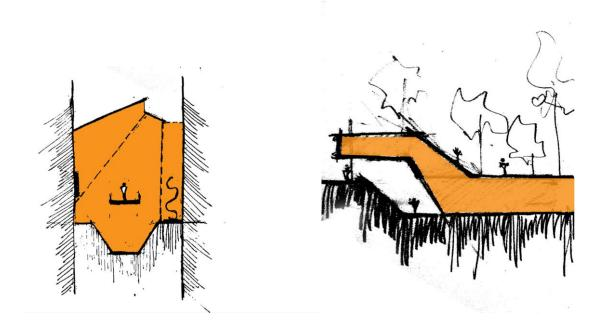




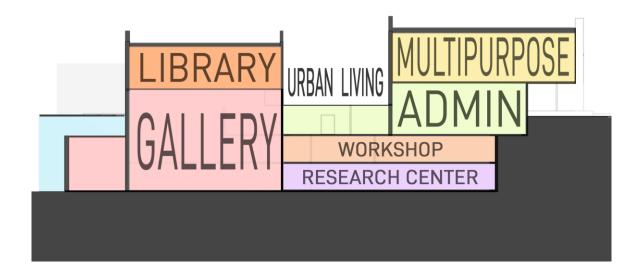
The pattern was generated by connecting the killing spots, mass graves and torture cells of Khulna city.

7.4 Sketches





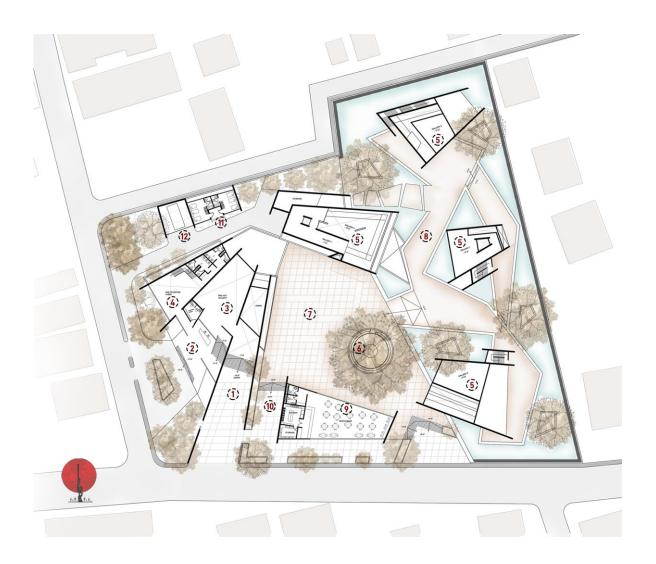
7.5 Program Diagram



RESIDENCE	ARCHIVE	DISPLAY	USE
DOCUMENTARY ROOM LIBRARY DEGITAL LEARNING LAB MULTIPURPOSE HALL CAFE / RESTAURANTS SOUVENIR SHOP RESIDENTIAL FACILITIES PARKING	MEETING SPACES PUBLIC SEMINAR ROOM WORKSHOPS ARCHIVE SECTION DEGITAL RESOURCE AREA RESEARCE CENTER	PROGRAM FACILITIES EXHIBTION HISTORY GALLERY PERMANENT GALLERY TEMPORARY GALLERY SCREENING ROOM	STUDIO GALLERIES LOCAL COMMUNITY SPACES DEBATE SPACES URBAN LIVING URBAN FACILITIES MEETING SPACES

7.6 Plan

7.6.1 Plan at lev. +4 ft

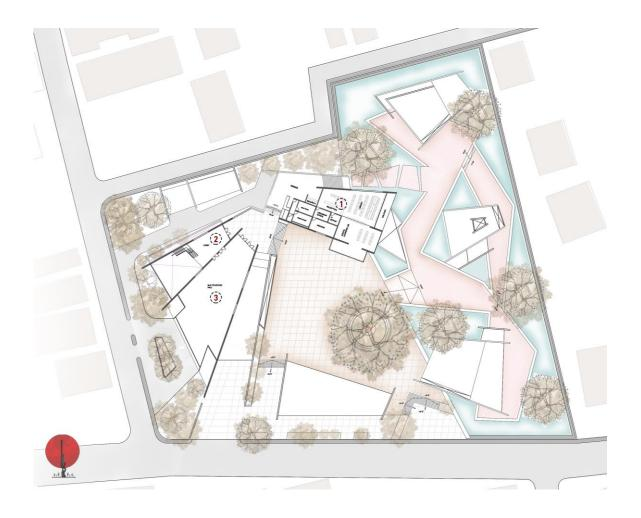


Legend

- 1. pedestrian entry
- 2. vehicular entry
- 3. pre-1971 gallery
- 4. multipurpose lobby
- 5. permanent gallery
- 6. project exit

- 7. exit plaza
- 8. open exhibition gallery
- 9. restaurant
- 10. site exit
- 11. residential facilities
- 12. parking

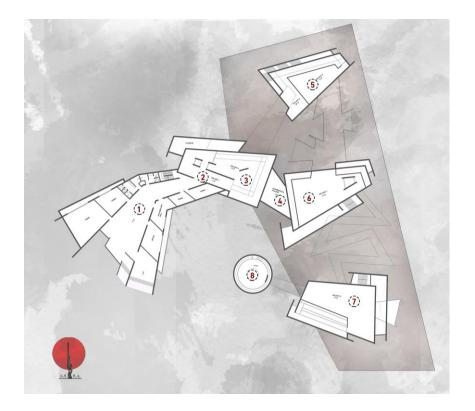
7.6.2 Plan at lev. +14 ft



Legend

- 1. library
- 2. multipurpose lobby
- 3. multipurpose hall

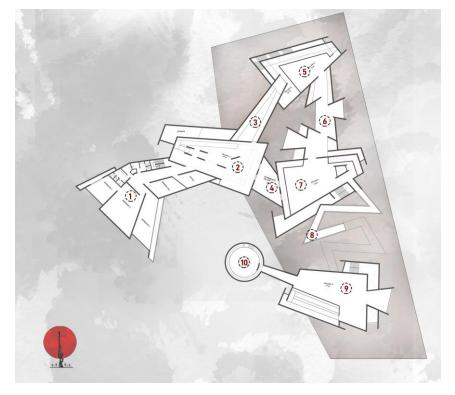
7.6.3 Plan at lev. -4 ft



Legend

- 1. pre-1971 gallery
- 2. gallery 1
- 3. gallery 2
- 4. intermediate gallery
- 5. gallery 6
- 6. gallery 7
- 7. gallery 9
- 8. project exit

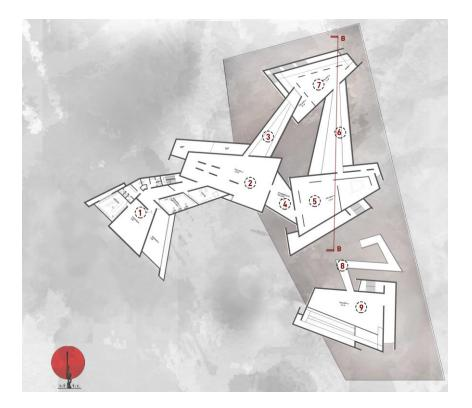
7.6.4 Plan at lev. -14 ft



Legend

- 1. workshop zone
- 2. gallery 2
- 3. ramp (gallery 2 to gallery 3)
- 4. intermediate gallery
- 5. gallery 6
- 6. intermediate gallery
- 7. gallery 7
- 8. ramp (gallery 7 to gallery 8)
- 9. gallery 9
- 10. project exit

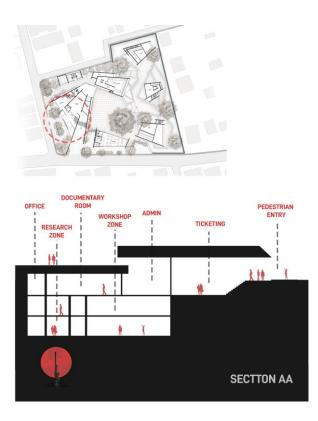
7.6.5 Plan at lev. -14 ft




Legend

- 1. research zone
- 2. gallery 3
- 3. ramp (gallery 2 to gallery 3)
- 4. intermediate gallery
- 5. gallery 4
- 6. intermediate gallery
- 7. gallery 5
- 8. ramp (gallery 7 to gallery 8)
- 9. gallery 8

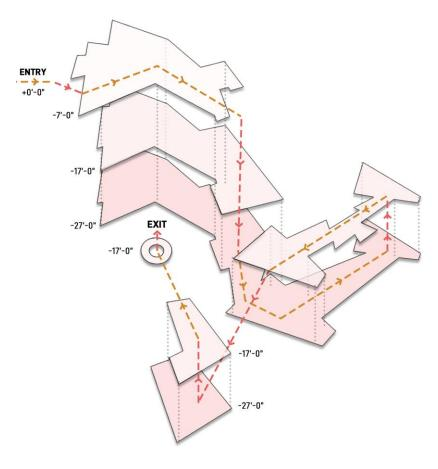
7.7 Spot Sections







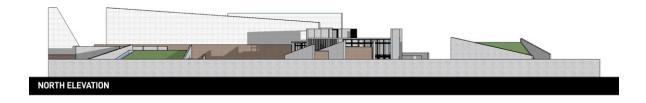
7.8 Circulation diagram

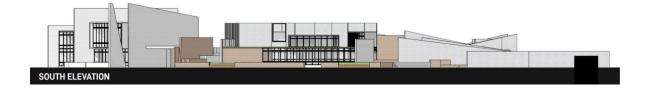


7.9 Sections



7.10 Elevations





7.11 Digital Visualization

























References

- [1] Turjoy Chowdhury, Photographer
- [2] একান্তরের বধ্যভূমি এবং গণকবর, মুকুমার বিশ্বাম
- [3] মুক্তিযুদ্ধে খুলনা মোল্লা আমীর হোমেন
- [4] Chuknagar Genocide , Muntasir Mamun
- [5] genocidemuseumbd.org